Farm for Sale

Busey Farm Brokerage



MCLEAN COUNTY - FARM FOR SALE

Richard Mullen Trust

80.00 Taxable Acres

West Township, McLean County, Illinois

Location The Richard Mullen Trust farm is located three miles North of Farmer City, Illinois. Its South boundary is the McLean/DeWitt county dividing		McLean County FSA Data						
		Farm #	3771		Tract #	5157		
		Total Acres:	80.00	Tillable Acres:		79.00		
line.		Corn Base:	39.35	Soybean Bas	se Acres:	39.35		
Legal Description		HEL:	No	Program: ARC		ARC-CO		
The East 1/2 of the Southeast 1/4 of Section 9,		PLC Yield Corn:	178	PLC	Yield SB:	58		
Township 21 North, Range 5 Ea Principal Meridian, West Towns	•	Real Estate Tax Information						
County, Illinois.	Ship, Needin	Parcel ID#	Acres	2017 Asses Value		2017 Taxes ayable 2018		
Listing Price		38-09-400-002	80.00	\$45,160.0		\$3,260.60		
80.00 Acres at \$12,000.00/A = \$960 Lease/Possession	,000.00	Yield History						
The farm will be lease free for the 2019 cropping				Corn		<u>SB</u>		
year.		2018		264		X		
Contact Information		2017		Х		77		
		2016		246		Х		
BUSEY BRO	BROKERAGE	2015		Х		66		
		2014		226		Х		
Steve Myers Joh	n Schuler	2013		Х		68		
	Broker							
	-962-2901 09-706-2427	Soil Test –May 2017						
busey.com		pH:6	5.2 P	:121 k	K:464			
301 E Cedar St. LeRoy, IL 61752 Phone: 309-962-2901 Fax: 309-962-6026								

Disclaimer: The information contained in this brochure is considered accurate. It is subject to verification and no liability for errors or omissions is assumed. There are no warranties, expressed or implied, as to the information herein contained, and it is recommended that an independent inspection of the property be made by all buyers.

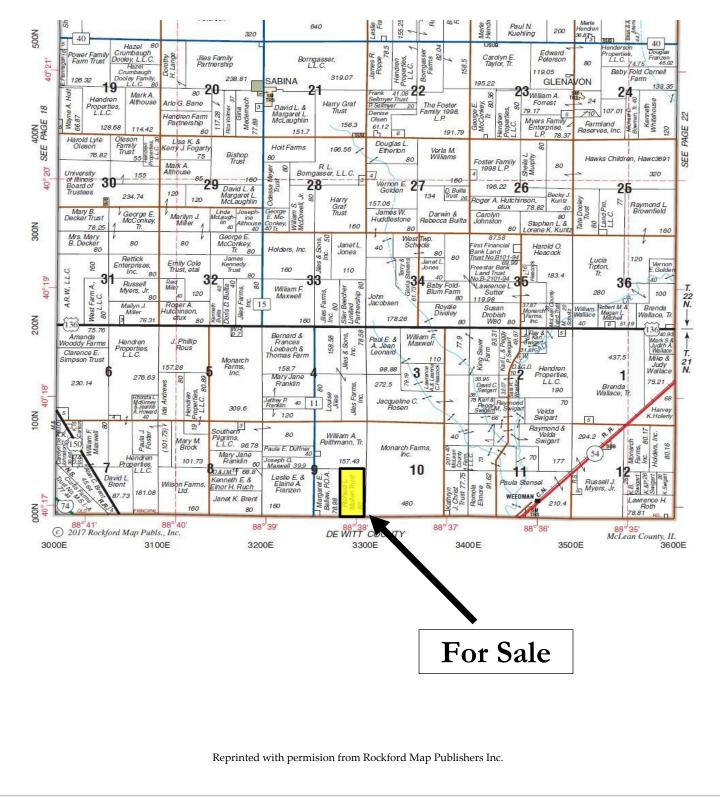
Agency: Busey Farm Brokerage, a division of Busey Bank, its agents and representatives, are agents of the Seller

Plat Map

WEST




T.21-22N.-R.5E.

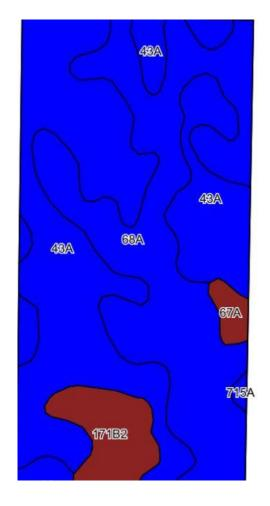


Disclaimer: The information contained in this brochure is considered accurate. It is subject to verification and no liability for errors or omissions is assumed. There are no warranties, expressed or implied, as to the information herein contained, and it is recommended that an independent inspection of the property be made by all buyers.

Agency: Busey Farm Brokerage, a division of Busey Bank, its agents and representatives, are agents of the Seller

Aerial Map and Soil Information





Soil Code	Soil Description	Acres	Percent of Field	Corn Bu/A	Soy Bu/A	Crop Productivity Index for optimum managment
43A	Ipava silt loam	39.30	49.20%	191	62	142
68A	Sable silty clay loam	33.33	41.60%	192	63	143
171B2	Catlin silt loam	5.74	7.20%	178	56	131
67A	Harpster silty clay loam	1.32	1.60%	182	57	133
715A	Arrowsmith silt loam	0.31	0.40%	190	61	140
	Weighted Average			190.3	61.9	141.5



Licensed Real Estate Broker Corporation

Steve Myers, Managing Broker

Phone: 309-962-2901

Cell: 309-275-4402

John Schuler Broker

Phone: 309-962-2901

Cell: 309-706-2427

Disclaimer: The information contained in this brochure is considered accurate. It is subject to verification and no liability for errors or omissions is assumed. There are no warranties, expressed or implied, as to the information herein contained, and it is recommended that an independent inspection of the property be made by all buyers.

Agency: Busey Farm Brokerage, a division of Busey Bank, its agents and representatives, are agents of the Seller